9A: Survey Card

Source: SCC

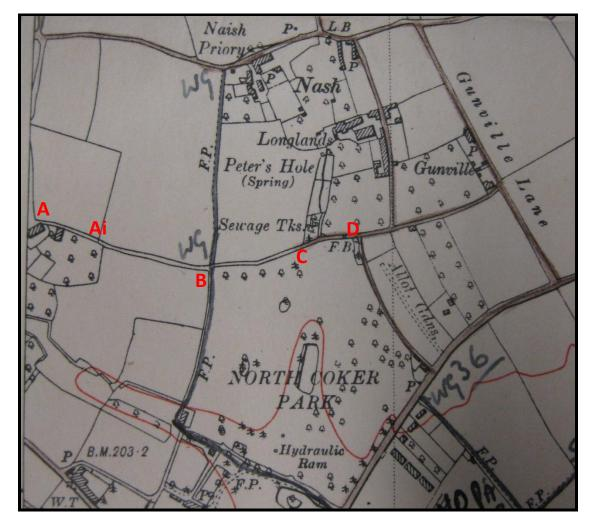
Reference: East Coker Parish No. 46

last Coke BOROUGH/URBAN DISTRICT/PARISH OF :-SOMERSET COUNTY COUNCIL NATIONAL PARKS & ACCESS TO THE COUNTRYSIDE ACT, 1949 SURVEY OF PUBLIC RIGHTS OF WAY. Path shown on 6" O.S. No. :- 90NW Kind of Path, i.e. F.P., B.R Parish No. of Path :- 46 DESCRIPTION :- The path starts at da con ats sewage ta 9 mins where rfel to car (Please continue on second card if necessary) Approved by Rural District Council Agreed by (Borough/Urban Parish Council/ Meeting) Walking Survey made by :-(Signed) (Signed) Chairman /C (Signed) Chairman /Clerk Date Date

9B: Survey Map


Source: SCC

Reference: Sheet XC. NW.



9C: Ramblers' Association Objection to the Draft Map (January 1960)

Source: SCC, Reference: YL 36 – 3151/D13



9D: Summary of Objections to the Draft Map & Statement

Source: SCC, Reference: 3151/D13

2. 11/2	pistrict or	No. (if	Name and Address of Objector	a motion	Observations by Clerk	Determination
Serial No. o Objection	Parish	known) on Draft Map (3)	and reference (if any) (4)	Nature or Leason for Objection	(6)	(7)
(1)	(2) East Coker		Ramblers' Association 3151/D41	(5) Omission of path from Sunville Lane to Flacket.	This is already a County road - objection withdrawn.	No action.
28.	do.	-	Ramblers' Association 3151/D16	Placket. "I part of the provided of the provided of the part of the provided o	Appears to be an ancient way.	Add bridleway.
29.	do.	-	Ramblers' Association 3151/D12	Omission of CRF. known as Back Street.	Partly an unclassified road - remaining section (170 yards) a CRF.	Idd CRF. to 9
			County Council		(of Back Street - approx. 170 yds.
30.	đo.	-	Ramblers' Association 3151/D29	Omission of path from "233" north-east to road.	Already a County road - objection withdrawn.	No motion.
31.	do.	-	Ramblørs' Association 3151/D14	Omisaion of path from Key Bridge to Daroole Cottages.	Objection withdrawn.	1 9/42
32.	do.	-	Ramblers' Association 3151/D28	Omission of path from road north of Abbot's Mill Bridge morth-easterly to Whistle Bridge.	Shown as a footpath on Deposited Railway Plans, 1855.	Add footpath.
33.	do.	9/39	Yeovil Rural District Council, 28 Kingston, Yeovil.	Route of path from Selena Road to Nash Lane incorrectly anown.	Agreed path should run west of route shown.	Map.
334	đo.	-	East Coker Parish Council	Omission of path from Wraxhill Road to East Coker Road.	Agreed.	Add footpath. 9/43
34.	do.	-	Ranblars' Association 3151/D21	Omission of CRF. from north end of Wicketsbeer Road generally easterly along Isles Lane to Sutton Hill.	Eastern end is a County road. ppears to be an ancient way.	
35.	do.	-	Ramblers' Association 3151/D30	Omission of path from spot height 297 east of Westfield Farm, west north-westerly to north- western corner of Jennings Plantation, thence south to junction with 9/5.	.ppears to be an ancient way.	do. 143
36.	đo.	-	Ramblers' Association 3151/D13	Omission of path from County road just east of Sewage Tanks westerly to County road.	Evidence of public user available.	And footpath. 44
37.	do.	-	Ramblers' Association 3151/D15	Omission of GRF, known as Dunnock's Lane from Fexhole generally sasterly to County road at "G.P.".	ppears to be an ancient way	. Add bridleway.
38.	do.	-	Ramblers' Association 3151/D11	Omission of path from junction with 9/35 at the point where it turns east, south south- westerly to road at Garden Row.	Ordered to be laid out as a public footpath by Quarter Sessions, Spring 1851.	dd footpath. 1
	ardington andeville		Ramblers' Association 3151/D33	Onission of path from Lyatts north along	Objection withdrawn. - H 10/32 sent of Remany -	no action.
40.	do.	- 1	Ramblers' Association 3151/D10	parish boundary. Omission of path fros junction with 10/31 and 10/28 west of Abland Copplee, south to County boundary and west to junction with 10/3	Appears to be an ancient highway.	da footpath.
	selbury uoknett	- F	amblers' Association 3141/D24 and	Omission of path from Easthams Bridge (B.M. 127.8) generally southerly along river to Pyke's Mill (Merriott).	greed.	(do. 11/60
		Η	laselbury Plucknett Parish Council			

9E: Draft Modification Map Second Schedule

Source: SCC

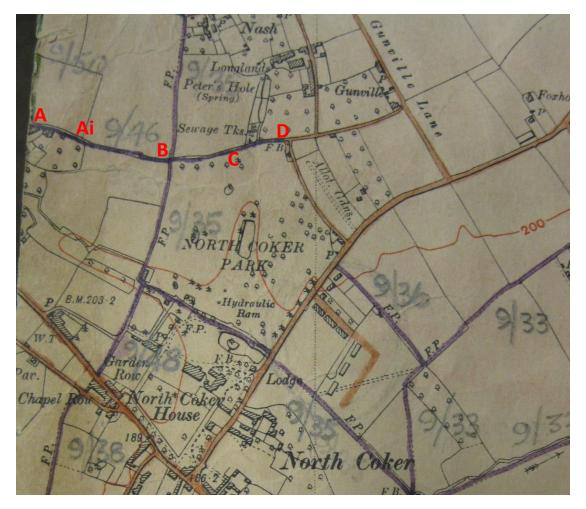
Reference: 9/46

	1		SECOND SCHEDULE	
			(Additions)	
Parish		Status	Description	-
East Chinno	ock	CRF.	From the top of Chinnock Pollow south-west along Green Lane to Back Lane.	
do.		CRF.	From County road at Stump Stone south down lane past Furzyclose Plantation to end of County road at Weston Farm.	
do.		CRF.	From County road on East Chinnock Hill, south and west along Green Lane to County road at The Rookery.	
East Coker	9/39	F.P.	From the new housing estate south to lane.	90 MW
do.	9/40	B.R.	Tarratt Lane from south of Little Tarratt to Dunnock's Lane.	90 mw
do.	9 41	CRF.	Northern section of Back Street - approximately 170 yards.	GONW
do.	9/42	F.P.	County road at Whistle Bridge south-west to County road near Netherton Road Bridge at north end of Sutton Bingham Reservoir.	90 SW
do.	9/43	F.P.	From end of cul-de-sac on the Wraxhill Road Housing Estate, east to the East Coker road.	gonw
do.	9/44	B.R.	From County road at Wicketsbeer Road junction, east along Isles Lane to County road.	905W 895E
do.	9/45	B.R.	From County road (Primrose Hill) south-east to Haygrove Plantation, thence north and east to end of County road at Westfield Farm.	(89NE (89SE
do.	9/46	B.R.	From end of County road at sewage tanks, west along lane to County road by chapel.	gonw
do.	9/47	B.R.	From County road at Foxhole east along Dunnock's Lane to County road (Pavyotts Lane).	gonni
do.	9/48	F.P.	From path 9/35 south to County road just west of Garden Row.	gonn
do.	9/49	CRF.	From end of County road by Naish Priory, west and south-west to spot height 233 on County road	. { 90 N W
do.	9/50	CRF.	From County road by chapel, north along Chapel Lane, thence east to Nash Lane.	(90NW) 89NG
do.	9/51	CRF.	From County road at Placket, north-west along Placket Lane to unclassified road by Furzy Knap.	JONW
do.	9 52	CRF.	From County road at Placket west to Gunville Lane.	90NW

9F: Provisional Map (1971)

Source: SCC

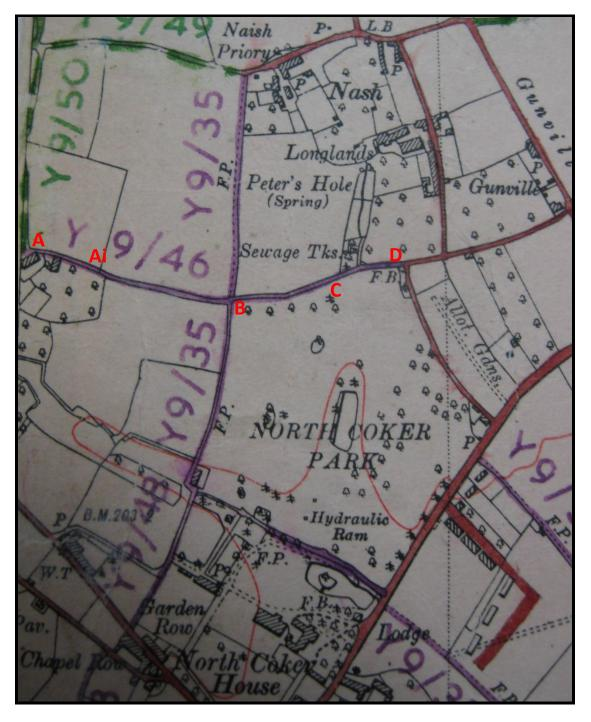
Reference: Sheet 5



9G: Definitive Map and Statement

Source: SCC

Relevant Date: 4th June 1956



TOTAL 46
(2) CONCISE DESCRIPTION OF PATH (TO INCLUDE WIDTH, NATURE OF SURFACE, MEANS OF ACCESS, OBSTRUCTIONS, STC.)
the mood of some texts
FROM: County road by Chapel TO: FP IT STARTS of End of county
TO:
runs west an g onaper.
NOT SHOWN ON THE
NOT SHOWN ON THE DEFINITIVE MAP 1.3.83.

Appendix 9: Definitive Map and Statement Preparation Records